Geophysical surveys using UAV's






Radai Oy

- Established in 2013
- Office Oulu and Rovaniemi
- Ari Saartenoja (MSc), CEO
- Arto Karinen (PhD, Physics), data analysis and modelling
- Markku Pirttijärvi (PhD), geophysics
- Ari Takanen, investor relations & international marketing
- Teemu Leppänen (D.Sc. Tech. candidate), measurement devices
- Christian Wieser (MSc Tech.), chief flight operations & safety officer
- Tuomo Karinen (PhD), geology
- Sami Halonen (D.Sc. Tech. candidate), business development
- Timo Kemppainen (MSc), Project Manager, quality management

Case study 1 UAV magnetic surveys



Radai magnetic UAV system



(Photos by M. Pirttijärvi)

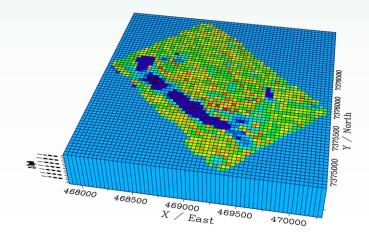
Radai magnetic UAV system

- Custom-made UAV with 780 W electric engine
- Wingspan 2.12 m, mass 3.5kg
- Autopilot follows waypoints designed for the survey
- Real-time telemetry link & control station with a PC surveillance software
- 3-component flux-gate magnetometer
 - \circ ± 1 nT resolution, 1 Hz sampling (1-3 samples/m)
- Base station (proton) magnetometer

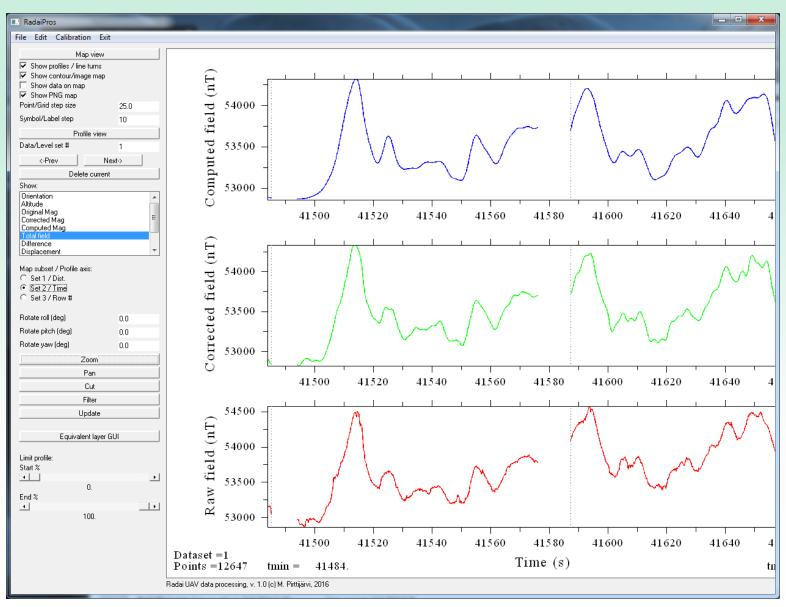


Data processing

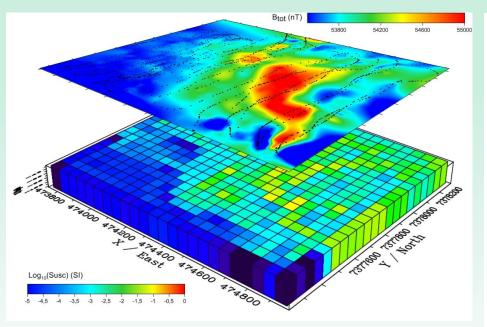
- Visualization as maps and profiles
- Data processing, flux-gate calibration, orientation correction
- Base station and heading correction
- Equivalent layer modelling (ELM)
 - Computation on even grid at constant altitude

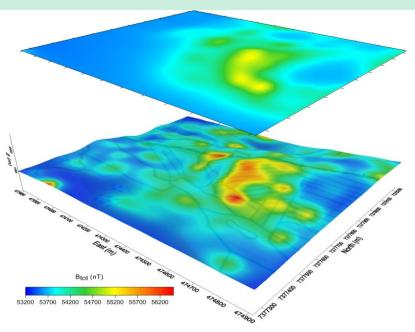


Data processing



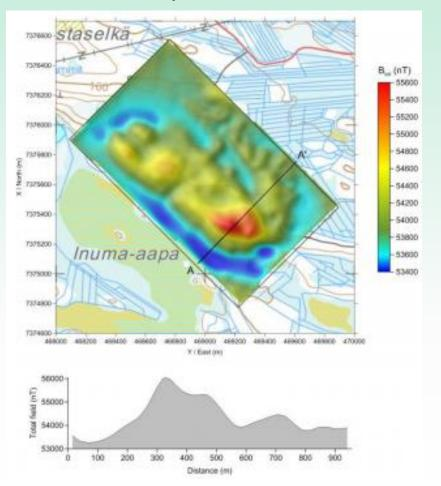
Data processing



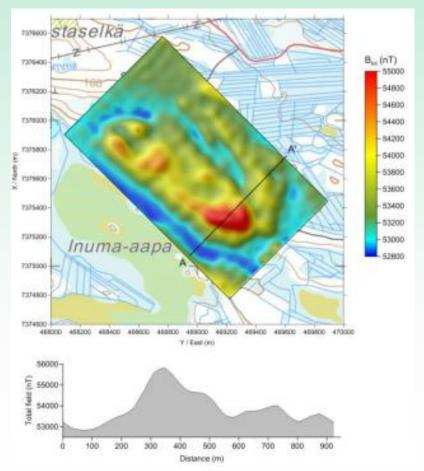


Survey results comparision

GTK's ground data upward-continued by 30 m



Radai's UAV data computed at the height of 30 m using ELM



Conclusions

- UAV based magnetic surveying is feasible
- Finer line spacing gives an advantage
 - More detailed than GTK airborne magnetic data
 - Comparable to ground data at the same height level
- Pros of UAV:
 - Affordable & cost-effective
 - Fast, safe & versatile
- Cons of UAV:
 - Targeted coverage, requires specific data analysis

Case study 2 UAV gamma radiation surveys

Radai gamma radiation system

- Custom-made quadcopter
- Payload 4kg, flight time 40 min
- Autopilot follows waypoints designed for the survey
- Real-time telemetry link & control station with a PC surveillance software
- Dual Bismuth Germanate (BGO) detector 106 cm3
 - High sensitivity performance
 - Energy response from 25 keV 3000keV
 - Weight 3.5 kg

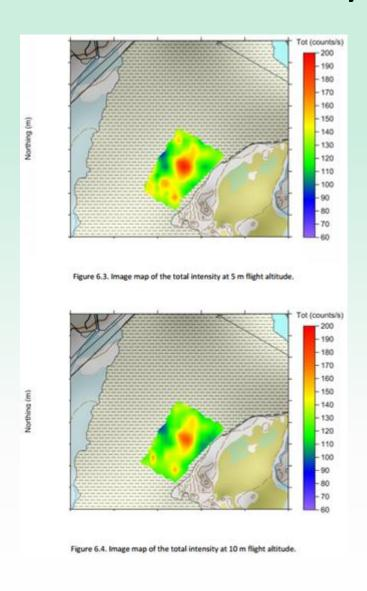
Radai gammaradiation UAV system

UAV parameters	Value Quad-copter	
Operation mode		
Electric engine	4 x W	
Axis span	1.0 m	
Propellers	50 cm	
Mass	8 kg (10 kg w batteries)	
Payload	< 5 kg	
Flight speed	0-25 m/s	
Flight time	up to 40 m	

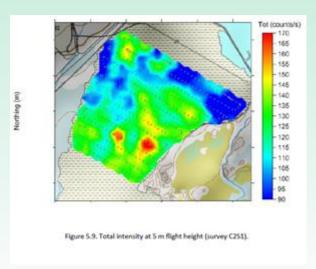


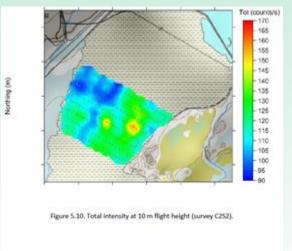
Fig. 2.1. Radai's Terrain Scout 3.2 UAV.

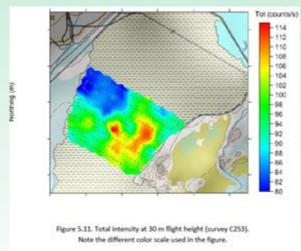
Gamma radiation survey results



Gamma radiation survey Total intensity

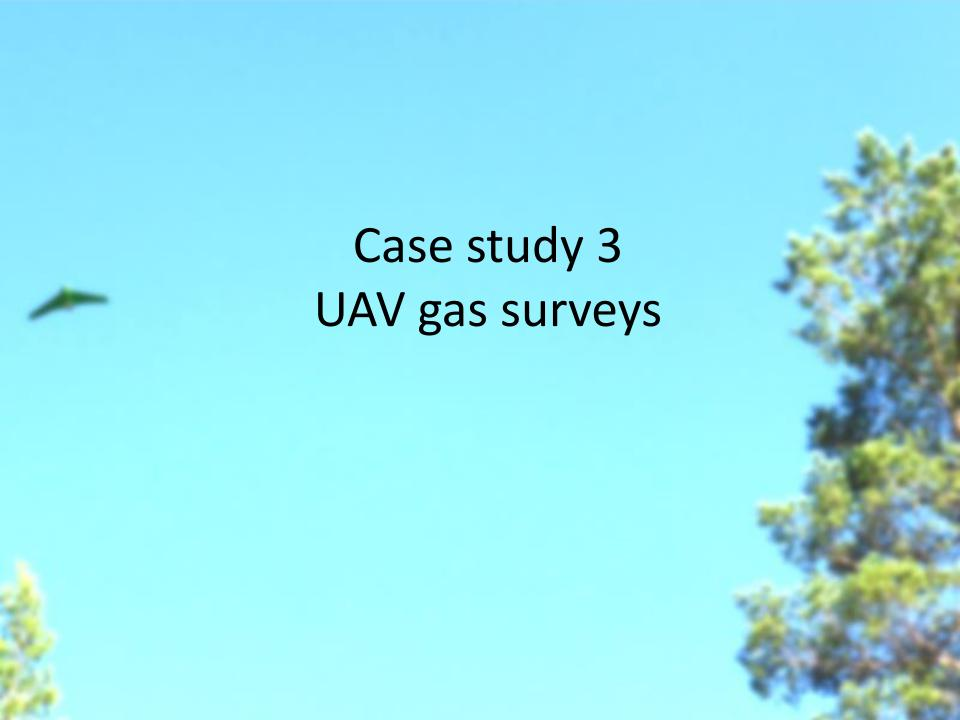






Conclusion

- Survey at 30m altitude corresponds quite well to result measured at lower height levels.
- Radiometric measurements with D320A spectrometer provides useful information from 30m altitude
- Larger sensor would provide more reliable radiometric results



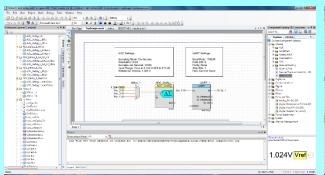
Radai gas survey system

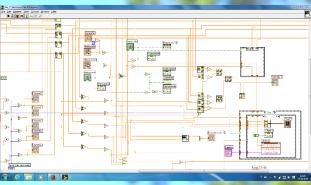
- Custom made gas sensor platform module prototype.
- Multiple sensor platform.
- Autonomous UAV operations.
- UAV can follow terrain model based on Lidar.
- Possible to integrate other survey devices to UAV.
- Data prosessing system under development

System development tools:

- Measurement electronics with sensor data logger and communication with software platform.
- Software platform for schematic drawing, configuration and programming.
- Analysis tools for data processing, modeling and result visualizing.

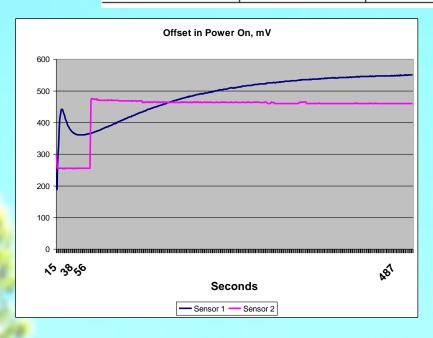


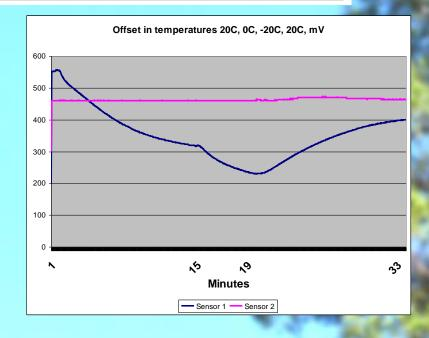




Sensor type comparison:

Methane sensors features					
	Sensor 1	Sensor 2	Sensor 3	Sensor 4	
Range of volume	500 to 10 000 ppm	500 to 10 000 ppm	5% to 100%	0% to 5%	
Resolution of volume			0,10 %	0,01 %	
Linearity of reading	-	-	20 %	20 %	
Accuracy of reading			20 %	20 %	
Warm up time	~ 3min	~ 3min	1min @ 98%	1min @ 98%	
Response time	~ 2min	~ 1min	30s @ 90% volume	30s @ 90% volume	
Long term zero drift			0,1% volume per month	0,1% volume per month	
Operation conditions	0C-40C, 30-95% RH	0C-40C, 30-95% RH	-20C-50C, 0-95% RH	-20C-50C, 0-95% RH	
Power	~300mW	~300mW	75-80mA	75-80mA	





Measuring System Analysis, MSA:

 Every measurement systems have variation. With MSA we ensure the suitability of the system for the application.

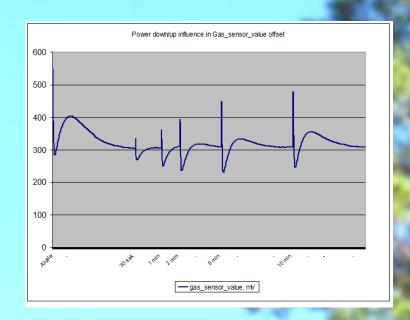
In case Gas Measurement MSA we select factors:

- Sensor type; repeatability, sensitivity, response time
- Gas content; offset, scale, linearity
- Temperature; temperature compensation
- Measuring method; on foot, UAV
- Measurement condition; laboratory, outdoor

Gas Measurement MSA tools:

- Test chamber
- Reference gases
- Sensors and measuring device
- Data analysis software; LabVIEW, RadaiLab, Minitab etc.





Gas survey test in Rusko landfill at Oulu

